Skip Navigation



- Subscribe
- • Renew
- • Give a Gift
- • Digital Edition

The Atlantic Home

Wednesday, October 24, 2012

SEARCH OUR SITE Go Follow the Atla

- Politics
- Business
- Entertainment
- International
- <u>Technology</u>
- National
- Health
- Magazine
- video



They Can't Both Be Right: Nate Silver vs. the Experts

James Fallows



A Good Debate for Obama, But Is It Enough?

Molly Ball



Romney's Path to 270 Remains Steep

Charlie Cook



Our 'Hair of the Dog' Recovery

Conor Ser

The Endangered Home Lender

Matthew O'Brien



How Your Job Predicts Your Vote

Derek Thompson



What 'Reservoir Dogs' Got Right: People

Siddhartha Mahanta



The NCAA Needs a New Rule Enforcer

Stephen A. Miller



In Japan, Anyone Can Be a Holographic Star

Patrick St. Michel



On Mob Justice in Nigeria

Teju Cole



Turkey's War on Journalists

Michael Koplow



The Missing Obama-Romney Debate on Egypt

Eric Trager



Curiosity's Cousins: Canada's Rover Fleet

Megan Garber



'A Supercomputer and a Population of Dolphins'

Alexis Madrigal



Can Dogs Catch Yawns From Humans?

Alexis Madrigal



Wild Horse Round-ups: Inhumane and Useless

Andrew Cohen



Occupy Wounded Knee

Emily Chertoff



RFK Jr.: My Cousin Is Innocent

Jennie Rothenberg Gritz



There's Detectable Cocaine in Italian Air

James Hamblin



Tango as Relationship Therapy

Amelia Rachel Hokule'a Borofsky



The Fastest Surgeon of the 19th Century

Matt Soniak

Presented by



After Citizens United: The New Price of American Politics

James Bennet



How One High School Revolutionized Its Writing Program

Peg Tyre

The Men Who Taught America to Watch Football

Rich Cohen

Presented by



Kids Analyze the Election

Kasia Cieplak-Mayr von Baldegg



How to Teach Yourself Lucid Dreaming

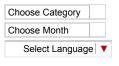
Kasia Cieplak-Mayr von Baldegg



A Haunting Time-Lapse of Seattle

Kasia Cieplak-Mayr von Baldegg





FAQ Follow On: Twitter | Google+ | Facebook | Tumblr

subscribe by RSS or Email

The American West, 150 Years Ago

MAY 24, 2012 | 151


312

Recommend 8.5k Tweet 1,488

In the 1860s and 70s, photographer Timothy O'Sullivan created some of the best-known images in American History. After covering the U.S. Civil War, (many of his photos appear in this earlier series), O'Sullivan joined a number of expeditions organized by the federal government to help document the new frontiers in the American West. The teams were composed of soldiers, scientists, and photographers, and tasked with discovering the best ways to take advantage of the region's untapped natural resources. O'Sullivan brought an amazing eye and work ethic, composing photographs that evoked the vastness of the West. He also documented the Native American population as well as the pioneers who were already altering the landscape. Above all, O'Sullivan captured -- for the first time on film -the natural beauty of the American West in a way that would later influence Ansel Adams and thousands more photographers to come. [34]

Use j/k keys or \leftarrow/\rightarrow to navigate


Choose: ○ 1024px • 1280px




A man sits in a wooden boat with a mast on the edge of the Colorado River in the Black Canyon, Mojave County, Arizona. At this time, photographer Timothy O'Sullivan was working as a military photographer, for Lt. George Montague Wheeler's U.S. Geographical Surveys Withe One Hundredth Meridian. Photo taken in 1871, from expedition camp 8, looking upstream. (Timothy O'Sullivan/Library of Congress)



Pah-Ute (Paiute) Indian group, near Cedar, Utah, in 1872. (Timothy O'Sullivan/National Archives and Records Administration) #



Twin buttes stand near Green River City, Wyoming, photographed in 1872. (Timothy O'Sullivan/Library of Congress) #




Members of Clarence King's Fortieth Parallel Survey team, near Oreana, Nevada, in 1867. (Timothy O'Sullivan/Library of Congress) #




5 The Pyramid and Domes, a line of dome-shaped tufa rocks in Pyramid Lake, Nevada, seen in 1867. (Timothy O'Sullivan/Library of Cor




Panoramic view of tents and a camp identified as "Camp Beauty", rock towers and canyon walls in Canyon de Chelly National Monume Tents and possibly a lean-to shelter stand on the canyon floor, near trees and talus. Photographed in 1873. (Timothy O'Sullivan/Library of Congress) #



7 Old Mission Church, Zuni Pueblo, New Mexico. View from the plaza in 1873. (Timothy O'Sullivan/Library of Congress) #



Boat crew of the "Picture" at Diamond Creek. Photo shows photographer Timothy O'Sullivan, fourth from left, with fellow members of Wheeler survey and Native Americans, following ascent of the Colorado River through the Black Canyon in 1871 (Timothy O'Sullivan/Library of Congress) #



Browns Park, Colorado, 1872. (Timothy O'Sullivan/Library of Congress) #




10 Shoshone Falls, Snake River, Idaho. A view across top of the falls in 1874. (Timothy O'Sullivan/Library of Congress) #



A man sits on a rocky shore beside the Colorado River in Iceberg Canyon, on the border of Mojave County, Arizona, and Clark County, 1871. (Timothy O'Sullivan/Library of Congress) #



12 Timothy O'Sullivan's darkroom wagon, pulled by four mules, entered the frame at the right side of the photograph, reached the center image, and turned around, heading back out of the frame. Footprints lead from the wagon toward the camera, revealing the photogra Photo taken in 1867, in the Carson Sink, part of Nevada's Carson Desert. (Timothy O'Sullivan/Library of Congress) #




 $\underline{13} \ \ \, \text{The mining town of Gold Hill, just south of Virginia City, Nevada, in 1867. (Timothy O'Sullivan/Library of Congress) \#}$



A wooden balanced incline used for gold mining, at the Illinois Mine in the Pahranagat Mining District, Nevada in 1871. An ore car wou parallel tracks connected to a pulley wheel at the top of tracks. (Timothy O'Sullivan/National Archives and Records Administration) #




15 In 1867, O'Sullivan traveled to Virginia City, Nevada to document the activities at the Savage and the Gould and Curry mines on the C Lode, the richest silver deposit in America. Working nine hundred feet underground, lit by an improvised flash -- a burning magnesiun O'Sullivan photographed the miners in tunnels, shafts, and lifts. (Timothy O'Sullivan/National Archives and Records Administration) #



 $\frac{16}{\text{(Timothy O'Sullivan/National Archives and Records Administration)}} \#$



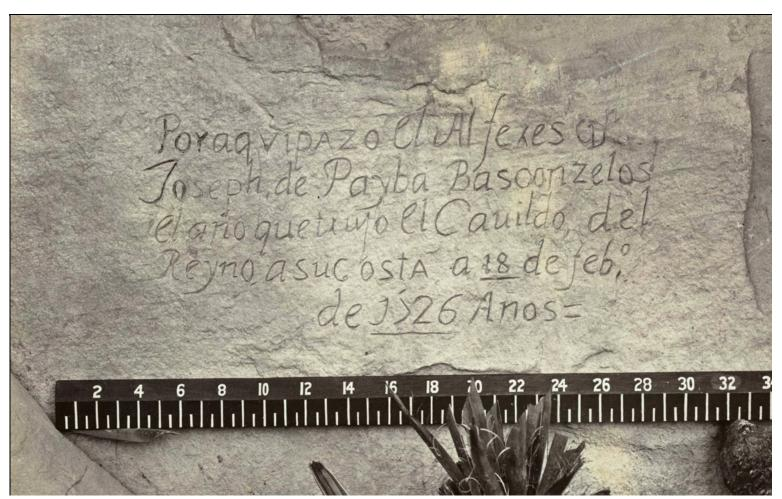
Headlands north of the Colorado River Plateau, 1872. (Timothy O'Sullivan/National Archives and Records Administration) #



 $\underline{18} \ \, \text{Native American (Paiute) men, women and children sit or stand and pose in rows under a tree near probably Cottonwood Springs (Wa County), Nevada, in 1875. (Timothy O'Sullivan/Library of Congress) \textit{\#}$



 $\underline{19}$ The junction of Green and Yampah Canyons, in Utah, in 1872. (Timothy O'Sullivan/Library of Congress) #




Nearly 150 years ago, photographer O'Sullivan came across this evidence of a visitor to the West that preceded his own expedition by 150 years -- A Spanish inscription from 1726. This close-up view of the inscription carved in the sandstone at Inscription Rock (El Mor Monument), New Mexico reads, in English: "By this place passed Ensign Don Joseph de Payba Basconzelos, in the year in which he he Council of the Kingdom at his expense, on the 18th of February, in the year 1726". (Timothy O'Sullivan/Library of Congress) #




21 Aboriginal life among the Navajo Indians. Near old Fort Defiance, New Mexico, in 1873. (Timothy O'Sullivan/Library of Congress) #



 $\underline{22}$ The Canyon of Lodore, Colorado, in 1872. (Timothy O'Sullivan/Library of Congress) #





23 View of the White House, Ancestral Pueblo Native American (Anasazi) ruins in Canyon de Chelly, Arizona, in 1873. The cliff dwellings v by the Anasazi more than 500 years earlier. At bottom, men stand and pose on cliff dwellings in a niche and on ruins on the canyon fluclimbing ropes connect the groups of men. (Timothy O'Sullivan/Library of Congress) #



 $24\,$ The "Nettie", an expedition boat on the Truckee River, western Nevada, in 1867. (Timothy O'Sullivan/National Archives and Records Administration) $\emph{\#}$




25 Man bathing in Pagosa Hot Spring, Colorado, in 1874. (Timothy O'Sullivan/National Archives and Records Administration) #




 $\underline{26}$ A distant view of Santa Fe, New Mexico in 1873. (Timothy O'Sullivan/National Archives and Records Administration) #



Maiman, a Mojave Indian, guide and interpreter during a portion of the season in the Colorado country, in 1871. (Timothy O'Sullivan/Library of Congress) #



 $\underline{28} \ \, \text{Alta City, Little Cottonwood, Utah, ca. 1873. (Timothy O'Sullivan/Library of Congress)} \, \textbf{\#}$



 $\underline{29}$ Cathedral Mesa, Colorado River, Arizona, 1871. (Timothy O'Sullivan/Library of Congress) #



30 Big Cottonwood Canyon, Utah, in 1869. Note man and horse near the bridge at bottom right. (Timothy O'Sullivan/Library of Congress)




Rock formations in the Washakie Badlands, Wyoming, in 1872. A survey member stands at lower right for scale. (Timothy O'Sullivan/Library of Congress) #



 $\underline{32}$ Oak Grove, White Mountains, Sierra Blanca, Arizona in 1873. (Timothy O'Sullivan/National Archives and Records Administration) #



Shoshone Falls, Idaho, in 1868. Shoshone Falls, near present-day Twin Falls, Idaho, is 212 feet high, and flows over a rim 1,000 feet (Timothy O'Sullivan/Library of Congress) #



The south side of Inscription Rock (now El Morro National Monument), in New Mexico in 1873. Note the small figure of a man standing center. The prominent feature stands near a small pool of water, and has been a resting place for travelers for centuries. Since at least century, natives, Europeans, and later American pioneers carved names and messages into the rock face as they paused. In 1906, a lipassed, prohibiting further carving. (Timothy O'Sullivan/Library of Congress) #

Related links and information

The life of Timothy H. O'Sullivan - Tucson Weekly, March, 2003 Timothy H. O'Sullivan's Photos - at the Librabry of COngress Timothy H. O'Sullivan - Wikipedia entry

Recommend 8.5k Tweet 1,488

Previous gallery | Next gallery | View All

Recent Entries







Wildlife Photographer of the Year 2012



Scenes From 21st-Century China

In Focus is updated with new photo stories nearly every day, checkout the <u>Archives</u>.

Follow along on <u>Twitter</u>, <u>Google+</u>, <u>Facebook</u>, or <u>Tumblr</u> — or subscribe to updates with <u>RSS</u> or <u>Email</u>

Join the Discussion

Like 1 person liked this.

Add New Comment	<u>Login</u>
Type your comment here.	
Real-time updating is paused . (Resume)	
Showing 2 comments	Sort by newest first ‡
Smitty	
Magnificent!	
1 month ago	<u>Like</u> Reply
Arthur Griffith	
Spectacular images from a different time.	
1 month ago	<u>Like</u> <u>Reply</u>

Subscribe by email RSS

blog comments powered by **DISQUS**

Just In

Armin Rosen 5:41 PM ET

What Are the Odds That Israel Just Attacked Sudan?

Voices

3

Derek Thompson

The Dark Side of Facebook's Triumphant Day

5:05 PM ET



Ta-Nehisi Coates

Stuff Black People Who Like White People Like
4:45 PM ET
Alexis C. Madrigal
Does Higher Energy Consumption Cause Greater
12:40 PM ET
• James Fallows
Inside Foxconn #5: Food
6:29 AM ET Robert Wright
Why Romney Is the War Candidate
Oct 23, 2012
• Garance Franke-Ruta
The Best Lady GOTV Video of 2012, Starring Lena
Oct 23, 2012
• Jeffrey Goldberg
Did the 'Neocon Puppet Masters' Get Outflanked by
Oct 23, 2012
• Clive Crook
An Inconsequential Debate
Oct 23, 2012
• Steve Clemons
VP Debate: Where Was the Gay-Marriage Question?
Oct 12, 2012
On Newsstands Now
Subscribe and SAVE 59% 10 issues JUST \$2.45/COPY
FIRST NAME
LAST NAME
ADDRESS 1
ADDRESS 2
CITY
STATE ZIP
EMAIL
Subscribe



James Bennet on campaign finance, James Parker on 50 Shades of Grey, a special report on American schools, and more

- Subscribe Help
- Faq Follow the Atlantic
- Masthead
- Merchandise
- Jobs
- Educational Program
- Privacy Policy
- Site Map Terms & Conditions Advertise

- PressContact Us
- Special ReportsAtlantic Scene
- **Events**

Copyright © 2012 by The Atlantic Monthly Group. All Rights Reserved. \underline{CDN} powered by Edgecast Networks.